

Cost effective monitoring of RWIS

Communication and maintenance

Authors.:

Bent J. Pedersen, MSc.E.E. Finn Krog Christensen, BSc.E.E. Karsten S. Johansen, Electronic Engineer



Or

how we at the same time

- reduced the transmission costs with 55 %
- reduced data collection duration with 70 %
- improved reaction time on communication incidents



Overview

- Organization of RWIS
- Technical structure of RWIS
- Communication in RWIS
- Summary
- Future development



Organization of RWIS

- 320 measuring stations
 - 150 owned by municipalities
 - 150 owned by The Danish Road Directorate
 - -20 owned by other road authorities

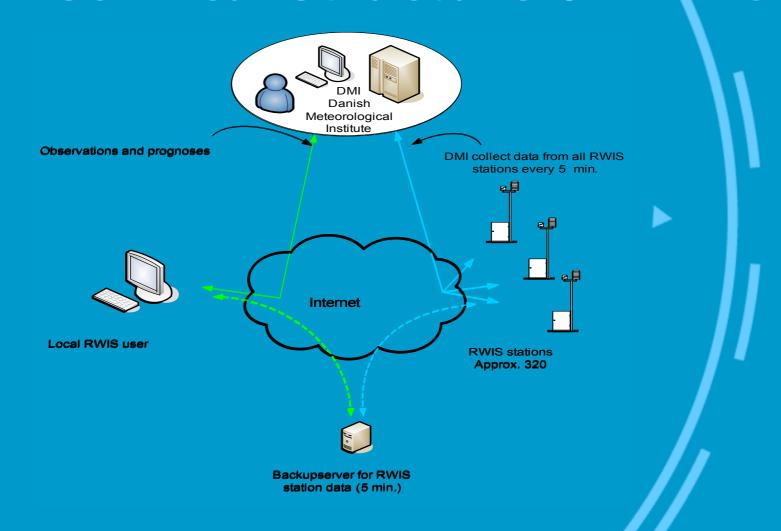


Organization of RWIS

- 320 measuring stations
- 100 % Internet connections
- 1 system database with observations and prognoses
- 1 back-up database for observations
- 1 web/java based presentation software



Technical structure of RWIS






- Samples of installations
 - Wireless low power installation








- Samples of installations
 - Redundant installation





- Video at measuring stations
 - WEBCAM for snow observations
 - PTZ cam for traffic observations

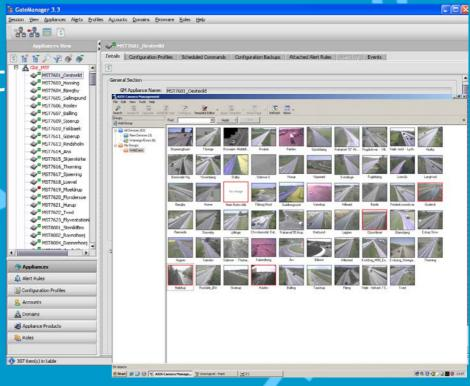




Tools for service and maintenance

- GateManager

- Webcam monit





Summary

- Improved data collection duration
 - 7 minutes → 2 minutes for 320 stations
- Economic savings for transmission
 - 1850 € → 815 € per station per year
- Better tools for maintenance
 - Automatic information on events, e.g. e-mails to service center



Future development

- Next challenges
 - Proactive failure service of measuring stations via GateManager
 - Increase system up time by statistics on failure events